

Welcome to the Bay of Green Bay National Estuarine Research Reserve (NERR) Site-Selection Public Meeting

Thursday, September 8, 2022

OBJECTIVES

- Share the preliminary recommended sites for the natural areas of the Bay of Green Bay NERR
- Receive public feedback about the preliminary recommended sites



AGENDA

- Welcome and Introductions
- Background on the Bay of Green Bay NERR designation
- Reserve System 101
- Overview of the Site Selection and Nomination Process
- Next Steps in the Designation Process
- Comments and Questions









NATIONAL ESTUARINE RESEARCH RESERVE SYSTEM

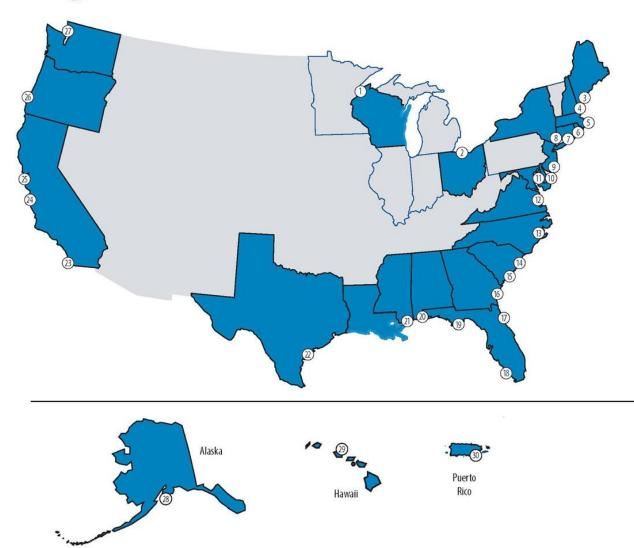
Applying Science and Education to Improve the Management of Estuaries

Erica Seiden

NORR

NATIONAL ESTUARINE RESEARCH RESERVES

A Network of 30 Protected Places



Great Lakes

- 1. Lake Superior, Wisconsin
- 2. Old Woman Creek, Ohio

Northeast

- 3. Wells, Maine
- 4. Great Bay, New Hampshire
- 5. Waquoit Bay, Massachusetts
- 6. Narragansett Bay, Rhode Island
- 7. Connecticut

Mid-Atlantic

- 8. Hudson River, New York
- 9. Jacques Cousteau, New Jersey
- 10. Delaware
- 11. Chesapeake Bay, Maryland
- 12. Chesapeake Bay, Virginia

Southeast

- 13. North Carolina
- 14. North Inlet-Winyah Bay, South Carolina
- 15. ACE Basin, South Carolina
- 16. Sapelo Island, Georgia
- 17. Guana Tolomato Matanzas, Florida

Gulf of Mexico

- 18. Rookery Bay, Florida
- 19. Apalachicola, Florida
- 20. Weeks Bay, Alabama
- 21. Grand Bay, Mississippi
- 22. Mission-Aransas, Texas

West

- 23. Tijuana River, California
- 24. Elkhorn Slough, California
- 25. San Francisco Bay, California
- 26. South Slough, Oregon
- 27. Padilla Bay, Washington
- 28. Kachemak Bay, Alaska

Pacific

29. He'eia, Hawai'i

Caribbea

30. Jobos Bay, Puerto Rico

PROPOSED

Bay of Green Bay, Wisconsin Louisiana



Over 1.4 Million Acres Protected

Vision: Resilient estuaries and coastal watersheds where human and natural communities thrive.







Mission: To practice and promote stewardship of coasts and estuaries through innovative research, education, and training using a place-based system of protected areas.



Locally Relevant, Nationally Significant







People

Science

Protected Places



System-Wide and National Programs

Research

- System-Wide Monitoring Program
- National Estuarine Research Reserve
 Science Collaborative
- Margaret A. Davidson Fellowship

Training

Coastal Training Program

Education

- Teachers on the Estuary
- K through 12 Estuarine Education

Stewardship



A Partnership Program

State role

- Land ownership and management
- Reserve staff members
- Program implementation
- Funding (30 percent match)

Federal role

- National policy and program guidance
- Technical assistance
- Program coordination
- Funding (70 percent)



Frequently Asked Questions

- 1. After designation, who owns and manages the reserve?
- 2. Does the designation of a reserve result in new federal regulations?
- 3. Does the designation of a reserve affect existing uses?



Thank you!

Erica.Seiden@noaa.gov



Site Coordination Committee

- Provide leadership and oversight to state designation
- Build statewide regional support for the Bay of Green Bay NERR
- Complete Site Nomination Document for submission to Governor's Office

Site Development Committee

- Draft Site-Selection Criteria
- Determine Relevant Coastal Geography
- Pre-screening to determine 3-5 optimal natural area candidate sites

Site Evaluation Committee

- Apply Site-Selection Criteria to natural area candidate sites
- Recommend a site/assemblage of natural areas for the NERR
- Delineate the boundaries of the natural areas site(s) of the NERR



Committees were formed to:

- Represent a range of interests around the bay
- Breadth of professional expertise
- Geographic representation

Members include representation from:

Oneida Nation

Wisconsin Sea Grant

Ducks Unlimited

Microsoft TechSpark Wisconsin

Calumet County Dept. of

Administration

Marinette School District

Friends of Gibraltar Schools

University of Wisconsin- Madison

Menominee Indian Tribe of Wisconsin

Department of Natural Resources

University of Wisconsin-Milwaukee

Wisconsin Coastal Management Program

Door County Soil & Water Conservation

University of Wisconsin-Green Bay

WI Tribal Conservation Advisory Council

NOAA Great Lakes Environmental Research Laboratory **UW-Extension**

US Fish and Wildlife Service

The Nature Conservancy

NEW Water

Fincanterri Marine Group

NOAA Great Lakes Environmental

Research Lab

Brown County Port & Resource

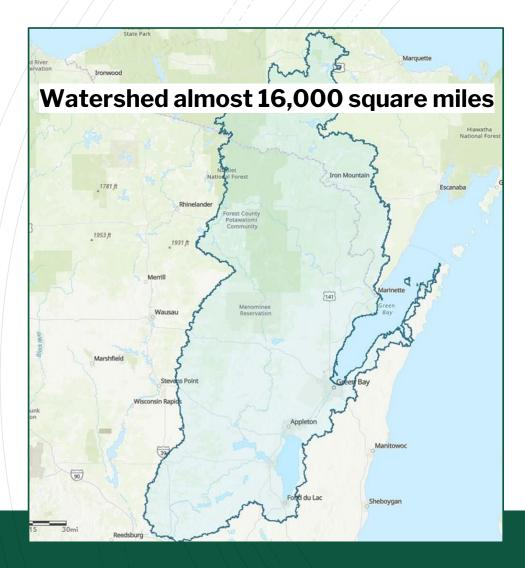
Recovery

Wisconsin Wetland Association





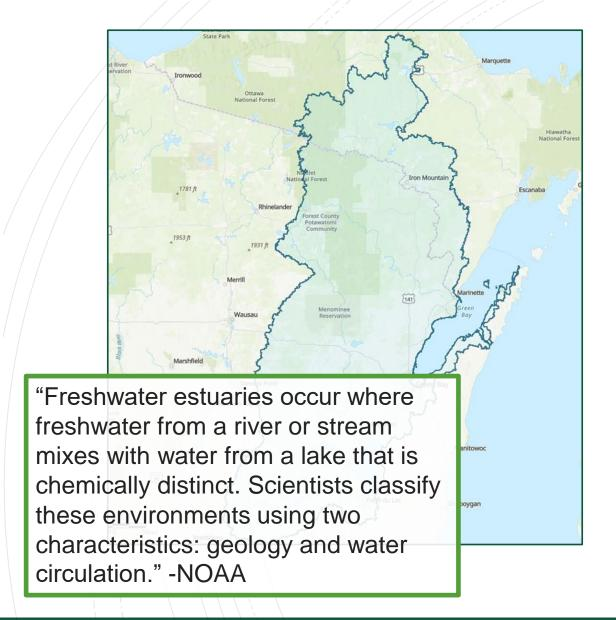
THE PROCESS TO SELECT THE NATURAL AREAS



The goal of pre-screening was to narrow the universe of the possible to a subset of most likely natural area sites to represent the Bay of Green Bay Estuary



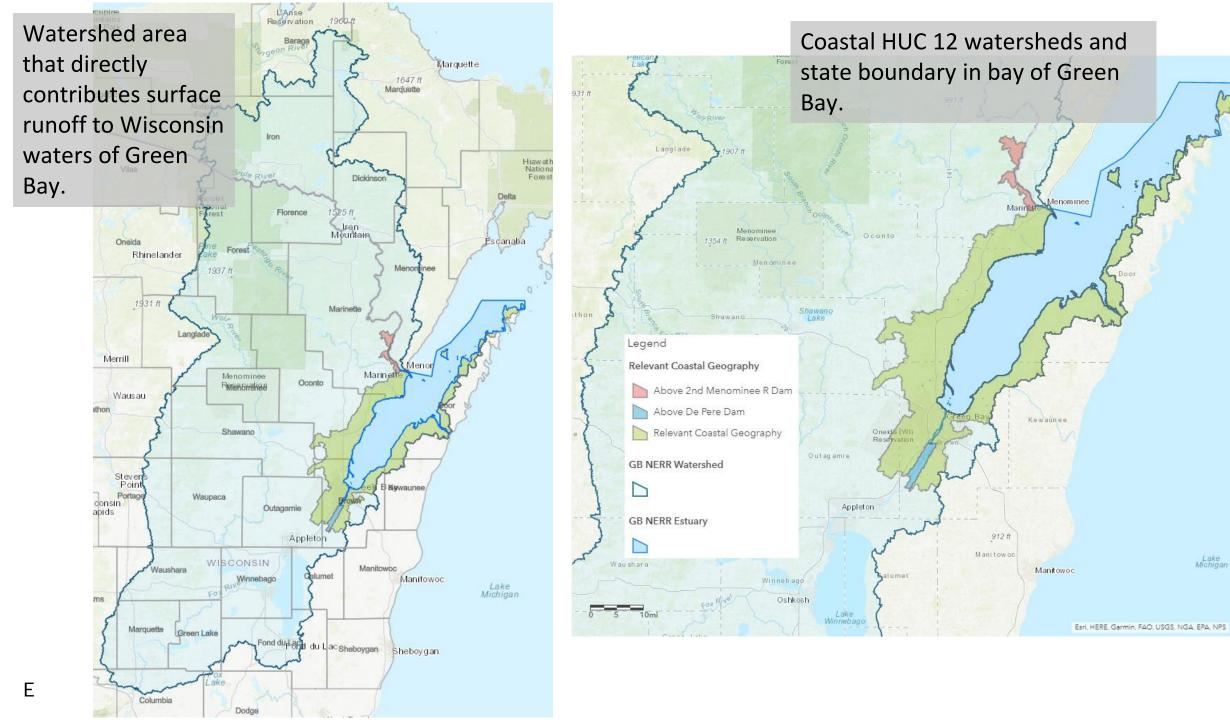


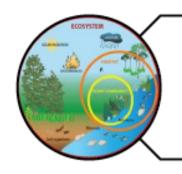


The Bay of Green Bay Estuary is a large, dynamic, and complex system

Site selection of natural areas must capture two important gradients:

- 1. The disturbance gradient from minimally impacted habitats to areas recently restored
- 2. The south-to-north gradient capturing the nutrient-rich waters of the Fox-Wolf watershed in the south meeting the nutrient-poor waters entering the bay from Lake Michigan





IDENTIFICATION OF POTENTIAL SITES THAT ARE REPRESENTATIVE

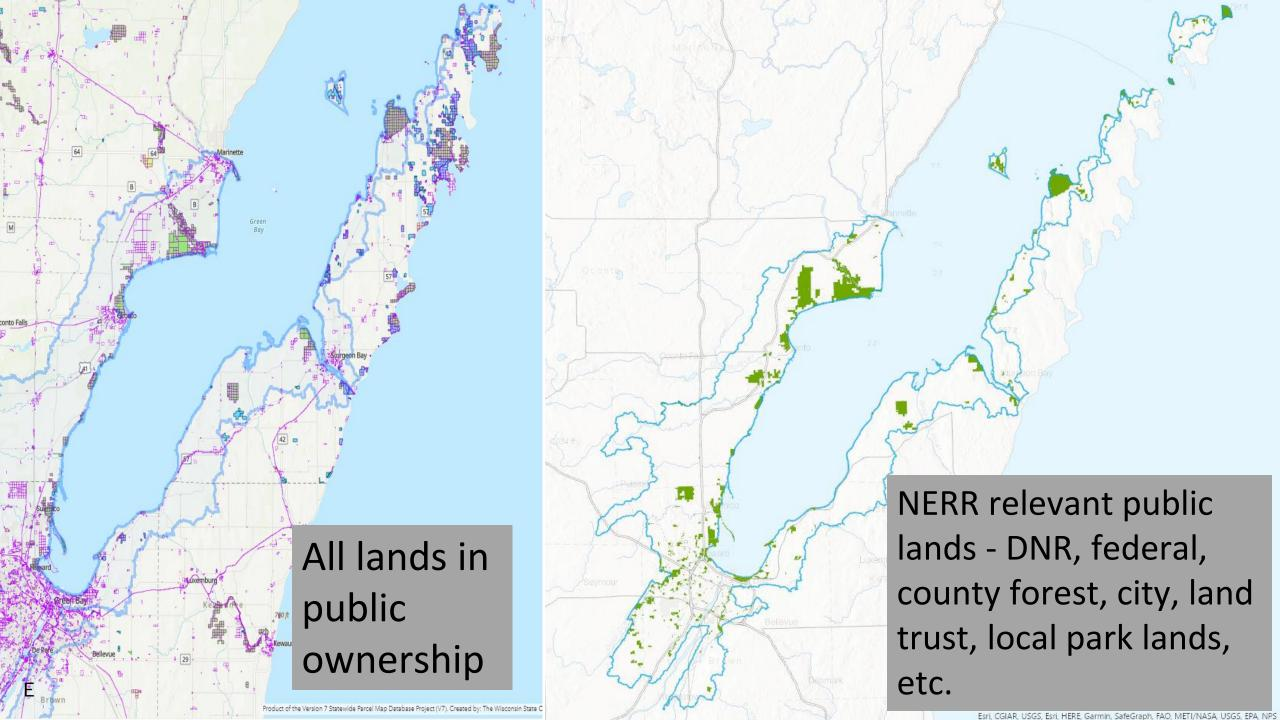
of the biogeography, suitable for long-term research and education, compatible with existing uses, and containing key land and waters to approximate an ecological unit. Look at potential sites within the entire biogeographic sub-region of the state.

Pre-screening

Narrow the field of possible areas for application of the detailed site criteria.

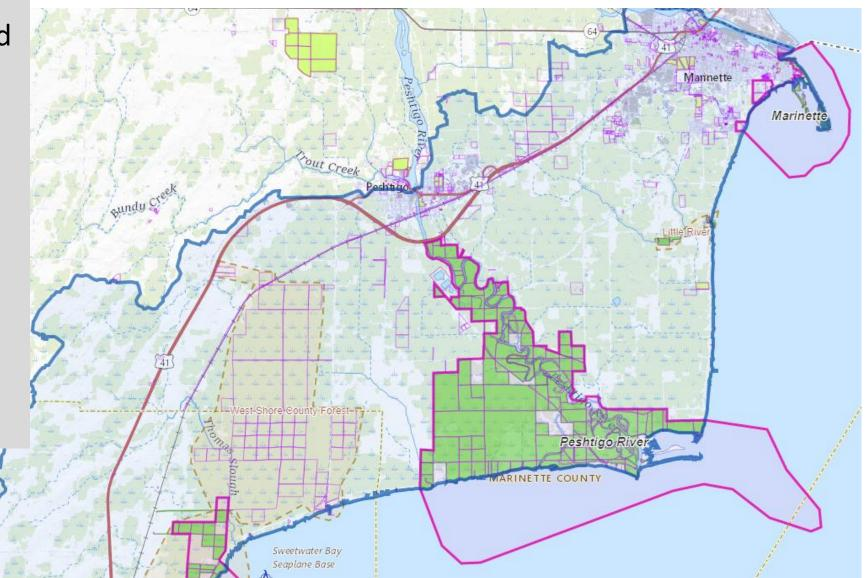
Four Pre-screening Criteria for the natural area sites:

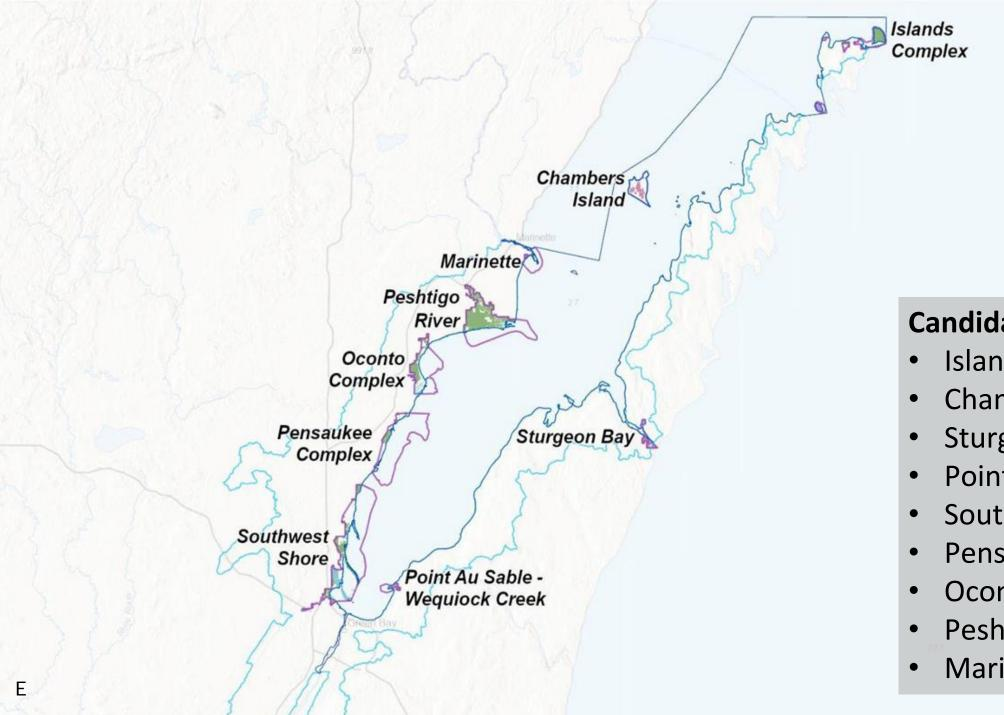
- 1. Is the area publicly owned or a land trust property?
- 2. Is the area coastal/estuarine?
- 3. Is the area connected to the estuary in a significant way?
- 4. Does the area have features aligned with the research and education goals of the NERR (i.e. not a playground)



Refinement and narrowing to draft **Candidate Site Areas**

- Candidate lands, grouped by geographic proximity & existing management units
- Adjacent aquatic habitat areas outlined
- Boundary outlines were for evaluation purposes
 - These are not the proposed NERR site boundaries





Candidate Site Areas

- **Islands Complex**
- Chambers Island
- Sturgeon Bay
- Point Au Sable
- Southwest Shore
- Pensaukee Complex
- **Oconto Complex**
- Peshtigo River
- Marinette



I. Environmental Representativeness



II. Value of the Site for Research, Monitoring, and Resource Protection



III. Suitability of the Site for Education and Interpretation



IV. Acquisition and Management Considerations



V. Natural Resource and Build Infrastructure Resilience to Climate Change Impacts



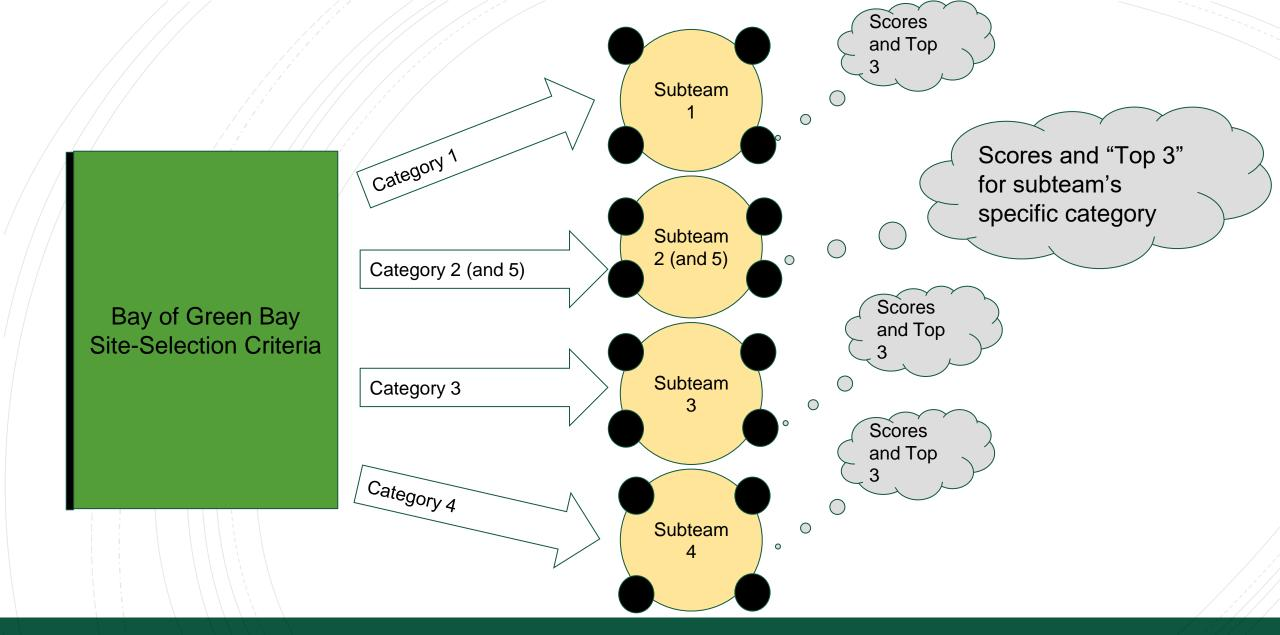
VI. Partnership Building



VII. Institutional Commitment

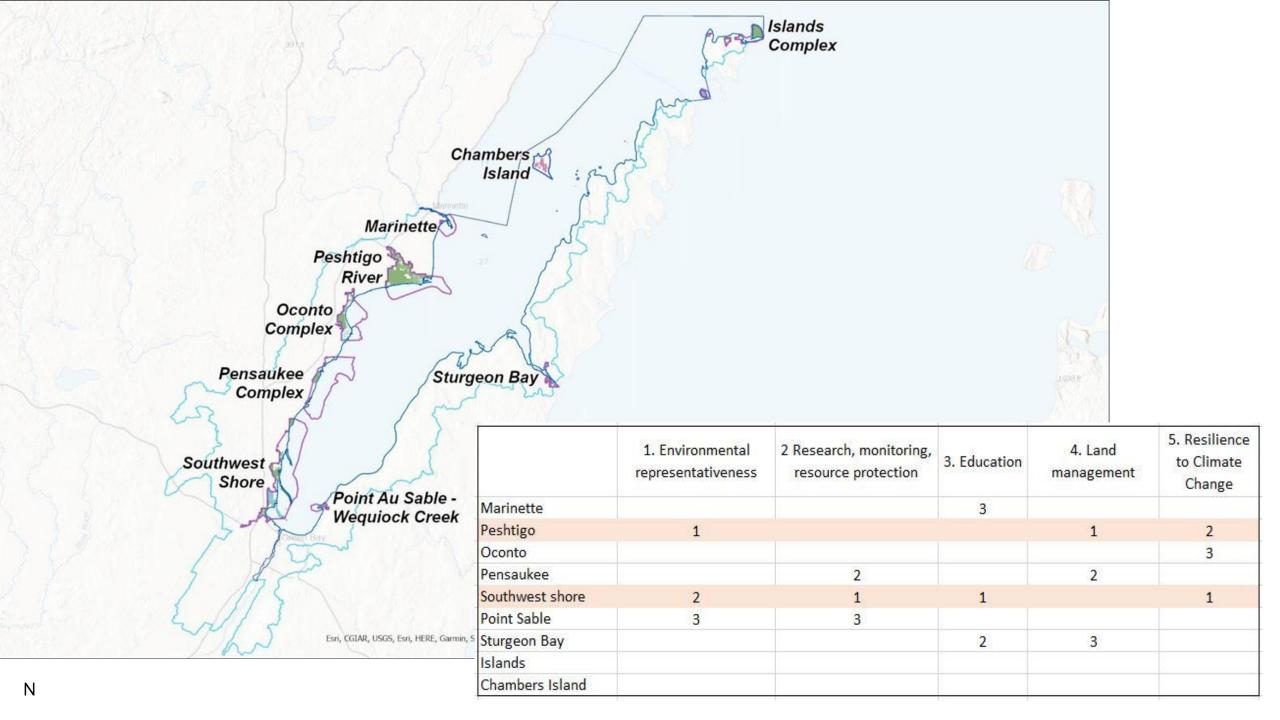
SITE SELECTION CATEGORIES – NATURAL AREAS







	1. Environmental representativeness	2 Research, monitoring, resource protection	3. Education	4. Land management	5. Resilience to Climate Change
Marinette			3		1500
Peshtigo	1			1	2
Oconto					3
Pensaukee		2		2	
Southwest shore	2	1	1		1
Point Sable	3	3			
Sturgeon Bay			2	3	
Islands					
Chambers Island					



Why consider a third location?

What's Missing?

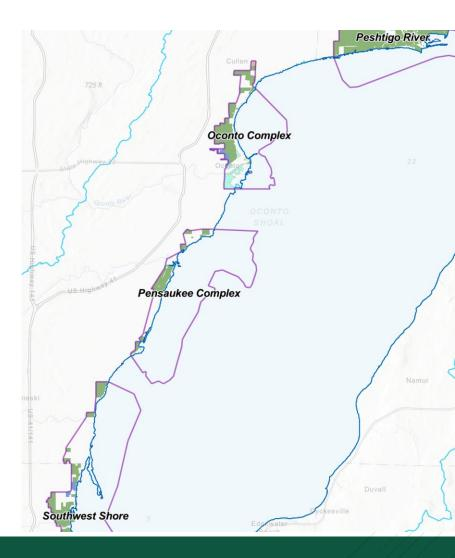
- East shore representation of the estuary
- Full water circulation patterns up the east shore
- Historical lower bay complex that stretched from west to (unrepresented) east shore
- UW-Green Bay as a land manager
- Maximizing populations NERR is serving (e.g. opportunity for public engagement with large number of visitors through Door County)



Should we add Pensaukee?

No, because...

- Doesn't overcome any of the items missing
- Large land area but doesn't add distinct habitats, geology,
 etc
- Has a lot of existing research and monitoring, but it's not exclusive to Pensaukee
- Lacks significant estuarine feature (mouth of Pensaukee River)





Should we add Point au Sable/Wequiock Creek?

Yes, AND combined it with Southwest Shore to make a Lower Bay candidate site because...

- Adds East shore representation of the estuary, adds different geology
- Adds some water circulation up the east shore
- Was historically part of the lower bay complex that stretched from southwest shore to Point au Sable
- Includes UW-Green Bay as a land manager (following same NERR management plan as others)
- Site has important Tribal history and involvement
- Close to university students and resources



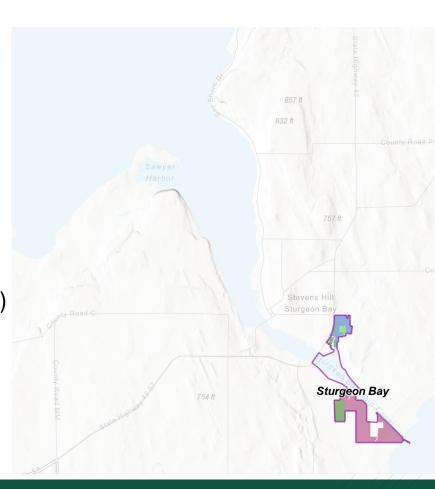
Point Au Sable - Weguiock Creek

Southwest Shore

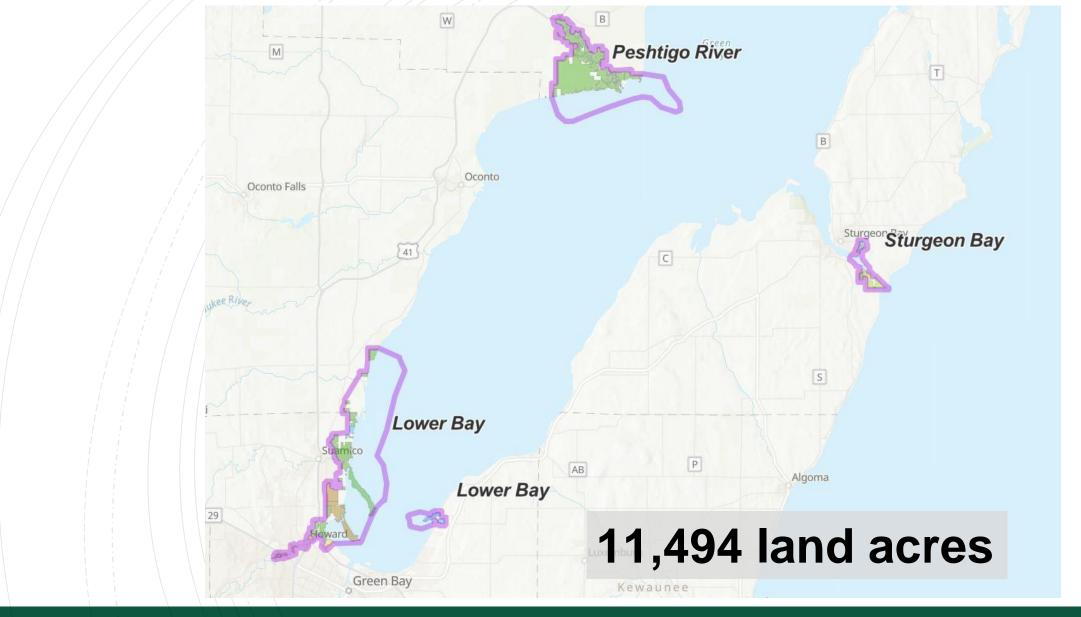
Should we add Sturgeon Bay?

Yes, because...

- Adds East shore representation of the estuary
- Adds more complete water circulation patterns up the east shore
- Opportunity for outreach, education, stewardship to Door County tourists, citizens, students
- Adds partners, access points
- Captures additional unique environmental features (habitat, species)
- Strawberry Creek and Big Creek add shorter river systems with different geology







PRELIMINARY RECOMMENDED SITES FOR THE NATURAL AREAS OF THE NERR



Partnerships not restricted by designation boundaries












NEXT STEPS IN THE SITE-SELECTION PROCESS

- Sept 15 Public comments due
- Week of Sept 19 Site Evaluation Committee considers public comments, makes final recommendation to Site Coordination Committee
- Week of Sept 26 Site Coordination Committee hears recommendation, vote on recommended sites
- Early October Conversations with relevant land managers; boundary delineation
- Late October Nomination document to Governor's Office





NATIONAL ESTUARINE RESEARCH RESERVE SYSTEM

The Designation Process
Next Steps and Roles

Bridget Faust-Accola

Site Nomination Document Review Process

Key considerations:

- Addresses minimum requirements in designation guidance
- Consistent with reserve system regulations
- Process met procedural requirements
- Public comments documented, considered

Review timeline:

3 to 4 months, on average

The Connecticut National
Estuarine
Research Reserve

Site Selection & Nomination Report

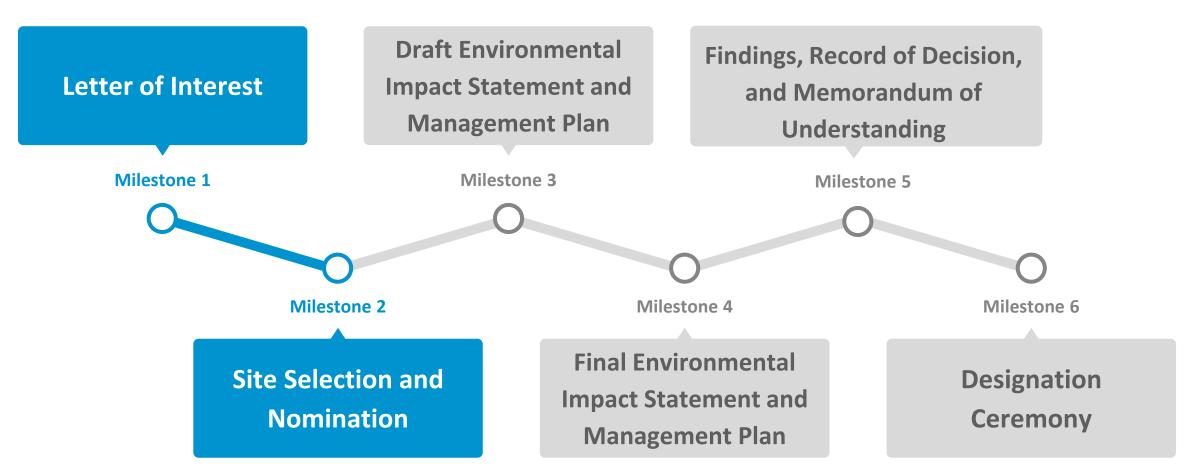
December 21, 2018







Designation Process and Milestones





Thank you!

Bridget.Faust@noaa.gov



Bay of Green Bay NERR Designation Timeline

2022	2023	2024		End of 2024
Select NERR Sites - Natural			Finding and Record of	
Areas	Select NERR - Education an	Decision	Designation	
	Write NERR Management Plan			
	Prepare Environmental Impact			
	Statement (with NOAA)	Develop NOAA-State MOUs		



NEXT STEPS FOR CONTRIBUTING FEEDBACK

Written comments should be sent to Emily Tyner, tynere@uwgb.edu

All written comments must be received no later than **September 15, 2022**



LEARN MORE





Emily Tyner tynere@uwgb.edu

